#### ZC Case Nos. 16-11 and 16-12 Response to Party Status Request Submitted by Georgia Avenue Corridor Neighbors ("GAN")

GAN Issue/Argument	Applicant's Response
Bruce Monroe as a Public Park: The reduction of the park from 2.5 acres to 1 acre exacerbates the "severe shortage" of park space in the Mid City Area Element.	The Applicant's analysis regarding how it addresses the priorities of developing affordable housing and preserving open space is attached hereto as Exhibit A. The analysis describes how the PUD addresses the priorities of developing affordable housing and preserving open space, and provides details on how the project is consistent with the District's priorities for balancing the need for open space with the equally important goal of developing housing, particularly mixed-income housing, in all areas of the city.
Public Services: There will be a great stress placed on the public services serving the community (transit, water, electric, gas, environment). Cumulative densities of projects along Georgia Avenue are not being considered holistically so to determine a comprehensive impact analysis on public services.	Development of the Bruce Monroe and Park Morton sites will not have any adverse impacts on the availability of public services. The civil sheets included in the architectural plans and elevations for each site include plans for utilities, grading, erosion and sediment control, and stormwater management, such that the details regarding all public services have been adequately reviewed and planned for in conjunction with the proposed developments. Moreover, the Applicant will coordinate with all applicable public utilities during the permitting process to ensure that adequate services will continue to be available for the existing and new uses.
Construction Impacts: GAN participants will uniquely bear the brunt of years of construction noise and dust. There will be a general degradation of quality of life from cumulative development along Georgia Avenue, especially from the two subject PUDs.	Construction issues are governed by the D.C. Construction Code and therefore are not within the Commission's jurisdiction. However, the Applicant will comply with all applicable laws and regulations regarding construction, noise, and air pollution, and will address the mitigation of all construction-related impacts during the building permit process.
Light and Air: GAN participants will have their light and air concretely impacted.	The Applicant made significant efforts to minimize the impact of the project on the light and air of neighboring property owners. For example, the multi-family buildings include setbacks and step-downs in deference to the scale of the surrounding row houses and to minimize the impact of their overall massing. As shown on the shadow studies attached hereto as Exhibit B, the proposed buildings on the Bruce

Monroe site, including the 90 foot tall apartment house, will not block the light and air of surrounding properties. The shadow studies demonstrate that the project will cast nominal shadows on the surrounding residential dwellings throughout the day, even at 3:00 p.m. in December when shadows are the greatest.

Moreover, the Applicant established significant setbacks between the proposed buildings on the Bruce Monroe site and the closest residential neighbors. To the north, the apartment house and senior building are separated from the closest residential dwellings by Irving Street, which has a 60-foot right-of-way. To the west, the senior building is separated from the closest residential dwellings by the new private street, which also has a right-of-way of 60 feet. Also to the west, the townhomes, which are only 40 feet in height, are separated from the closest residential dwelling by their 15 foot rear yards, a proposed 3'-6" tall privacy fence, and ornamental trees in this location. See pp. G11 and L07 of the Architectural Plans and Elevations (Ex. 35A). To the east of the Bruce Monroe site is the commercial corridor of Georgia Avenue; to the south is the proposed public park. Therefore, the design, massing, and placement of the buildings on the Bruce Monroe site respects existing dwellings and will not result in any adverse impacts to light, air, or privacy of any adjacent properties.

Water Runoff: The number of approved high density units along Georgia Avenue will increase the amount of paved and impervious surfaces in the area, and thus increase water runoff. Reducing the size of Bruce Monroe Park will eliminate one of the few remaining green spaces that helps mitigate water runoff issues in the area.

The majority of the Bruce Monroe site currently drains to the southwest. There is little existing storm drain infrastructure on the site, and no apparent stormwater controls.

Upon development, stormwater runoff will be significantly reduced, since the site will be subject to the 2013 Stormwater Management Regulations, which are more stringent than the stormwater regulations that were previously applicable to the site. All site runoff will be captured on-site and safely conveyed into the public combined sewer system (not onto public streets or adjacent properties). The site's drainage characteristics will be vastly improved from existing conditions, which will alleviate existing off-site drainage concerns that may exist in the surrounding area. Moreover, stormwater in the public right-of-way ("ROW"), which is directed to public ROW storm drains, will also be reduced since the project incorporates new planting areas along the public ROW.

The Applicant notes that the individuals who submitted personal statements as Attachment B to GAN's submission live

on the north side of Irving Street, NW, to the northwest of the Bruce Monroe site. Thus, those individuals will not experience any flooding or water damage, since water will naturally flow in the opposite direction from their home.

In addition, the proposed development of Bruce Monroe and Park Morton integrate a host of sustainable features and will be certified under the Enterprise Green Communities ("EGC") standards. Although only 35 points are required to be EGC Certified, the Applicant proposes to achieve 67 points for the apartment house and senior building and 50 points for the townhomes on the Bruce Monroe site, and 50 points for the multi-family apartments and townhomes on the Park Morton site. See Conceptual Enterprise Green Communities scorecards included as Sheets A27-A30 of Ex. 35A (Z.C. Case No. 16-11) and Sheets A42-A45 of Ex. 30A (Z.C. Case No. 16-12). Sustainable features that will be implemented as part of the EGC include erosion and sediment control techniques, efficient irrigation and water reuse, advanced water conservation, surface water management, and high quality water drainage. Id.

Finally, the Applicant notes that evaluation of these types of environmental impacts are best conducted by the District Department the Environment, and accordingly will be part of the building permit process. See Z.C. Order No. 13-14, Finding of Fact No. 175; see also Foggy Bottom Association v. District of Columbia Zoning Comm'n, 878 A.2d 1160 (D.C. 2009).

Parking: The public onstreet parking that GAN members currently enjoy will become over-saturated for existing residents. The proposed developments at Bruce Monroe and Park Morton incorporate significant on- and off-street parking spaces, such that existing public on-street parking will not become oversaturated. Both projects meet or exceed the amount of parking required by the Zoning Regulations.

The project will add 16 new on-street parking spaces located on the new private street for residents and guests of the project, as well as 99 below-grade parking spaces within the proposed buildings. This total supply exceeds the 79 spaces required by the Zoning Regulations and will adequately serve the needs of the site's residents and guests so that they will not need to utilize existing public on-street parking spaces. Thus, the proposed project will not result in an increased demand for parking on existing public streets. In reviewing the Bruce Monroe project, DDOT determined that the "residential parking provision of about one space per three multi-family units is generally consistent with other recent projects in similar

walkable, transit-friendly neighborhoods." See DDOT Report (Ex. 44), p. 7. DDOT also determined that the "site is well served by public transit" (*Id.* at p. 9), and did not indicate that traffic or parking associated with the project would adversely impact existing or planned bus routes on Georgia Avenue, Irving Street, or Columbia Road.

In the case of Park Morton, the project will provide a total of 109 parking spaces (71 below-grade parking spaces for the multifamily apartment house and 38 off-street surface parking spaces for the stacked flats/townhomes), which will adequately serve the needs of the site's residents. In reviewing the project, DDOT determined that the "new street network has the potential to **create approximately 25 new curbside parking spaces** in the vicinity when taking into account the spaces created by the new streets and the existing spaces lost in order to allow for new intersections on Morton Street and Park Road." *See* DDOT Report (Ex. 36), p. 8 (emphasis added). The DDOT Report also noted that the "multi-family residential parking provision of one space per two units is generally consistent but slightly higher than other recent projects in similar walkable, transit-friendly neighborhoods." *Id.* at p. 10.

Traffic: The high density building will exacerbate traffic and congestion on the two busiest one-way, single lane, through streets in Northwest, DC (Columbia Road and Irving Street).

Georgia Avenue and Columbia Road serve important bus routes, and buses will see significant increases in use and abuse.

Emergency responders will be impacted by traffic jams on Georgia Avenue, Columbia Road, and Irving Street, As set forth in the Applicant's Transportation Impact Study ("TIS"), dated November 1, 2016, and prepared by Symmetra Design (Ex. 33 in Z.C. Case No. 16-11), the transportation network surrounding the Bruce Monroe site is diverse and robust given the availability of Metrorail, Metrobus, bicycling and walking as viable transportation options. In addition, the Applicant has proposed significant Transportation Demand Management ("TDM") measures that will encourage use of non-automobile modes. The combination of transportation options and the TDM program will help to reduce traffic and parking demand associated with the PUD. Moreover, the TIS found that (i) with build-out of the Bruce Monroe PUD, there will be a "negligible increase in delay to motorists" at two intersections within the study area, (ii) all other intersections will "continue to operate at or above the LOS [level of service] threshold," and (iii) the intersections created by the new private street with Columbia Road and Irving Street will "both operate at LOS "A" during the AM and PM peak hours." See TIS, p. 11. In addition, the project will "allow for improved pedestrian conditions with new sidewalks along both sides of the new private street. Pedestrian facilities adjacent to the site will adhere to DDOT standards." Id.

DDOT reviewed the TIS, confirmed that the Applicant utilized sound methodology to perform its analysis, and recommended approval of the application. In its review, DDOT found that the "site design has the potential to disperse site traffic in a way that minimizes the action's impact on the external road network and improve connectivity to adjacent neighborhoods." *See* DDOT Report (Ex. 44, p. 2). DDOT also concluded that "future residents and retail visitors are likely to utilize transit, walking, and bicycling at high rates, thus auto use is likely to be low, resulting in the PUD generating a nominal number of new trips (40 AM trips and 57 PM trips). *Id.* at 2 and 8 (emphasis added). DDOT also found that the PUD would "generate a moderate number of new... transit trips," such that the surrounding buses will not experience significant increases in use or abuse as a result of the project. *Id.* 

Thus, the only evidence of record in this case demonstrates that the project will not have any adverse impacts on traffic or on the existing transit system.

Land Value: GAN
participants will experience
directly the destabilization
of their land values and
will be uniquely presented
with the very real threat of
displacement due to higher
property values, rents, and
housing costs brought on
by the cumulative projects
along the Georgia Avenue
Corridor.

GAN has not submitted any empirical data to support its claim that the proposed projects will have any adverse impacts on land values, rents, or housing costs. To the contrary, the Applicant believes that given the mix of uses and income ranges included in the projects, the proposed redevelopment of Bruce Monroe and Park Morton will help to preserve property values and provide a variety of rental rates and housing types that will improve the surrounding area.<sup>1</sup>

The projects have been designed to provide much-needed new replacement public housing units, affordable housing, and market-rate housing. For example, the two projects collectively will provide a total of 462 new residential units. Of those, 147 units (32%) will be public housing units; 155 units (33%) will be affordable units; and 160 units (35%) will be market-rate units. The 155 affordable units will be reserved for households earning up to 60% of the AMI, thus creating housing that is affordable for teachers, police offers, and other working professionals in the District. Thus, the redevelopments will

<sup>&</sup>lt;sup>1</sup> The Applicant notes that other recently approved projects along the Georgia Avenue corridor include both market rate housing and a substantial amount of affordable housing. See e.g. Z.C. Order No. 08-26 (approving an apartment house at 3232 Georgia Avenue, NW, with a total of 69 residential units, including 34 units (50%) devoted to households earning between 60% and 80% of the area medium income); Z.C. Order No. 13-10 (approving an apartment house at 3212 Georgia Avenue, NW, with a total of 105 residential units, including approximately nine units (8% of the residential gross floor area) devoted to households earning up to 50% and 80% of the AMI); and Z.C. Case No. 10-26 (approving an apartment house at 3321 Georgia Avenue, NW, with a total of 112 residential units, including 8% of the residential gross floor area devoted to households earning up to 80% of the AMI).

create new communities that are truly mixed-income, will help maintain economic stability, and will meet the goals of the District's New Communities Initiative, which is a program designed to revitalize communities plagued with severely distressed housing, poverty, high crime and economic segregation.

The resulting development programs will feature mixed-income housing, parks, and street improvements to better link the community to the rest of the neighborhood. As a result, the type of development programs proposed for the Bruce Monroe and Park Morton sites will not create any adverse impacts related to the destabilization of land values, but will rather help to provide a diverse housing stock that is affordable to a range of incomes. Moreover, the provision of new mixed-income communities is consistent with Policy H-1.2.3 of the Comprehensive Plan, which states that "investment strategies and affordable housing programs [should] distribute mixed income housing more equitably across the entire city, taking steps to avoid further concentration of poverty within areas of the city that already have substantial affordable housing" (10A DCMR § 504.8)) and Policy H-1.4.4, which encourages "efforts to transform distressed public and assisted housing projects into viable mixed-income neighborhoods, providing one-for-one replacement within the District of Columbia of any public housing units that are removed. Target such efforts to locations where private sector development interest can be leveraged to assist in revitalization" (10A DCMR § 506.10). Consistent with these policies, the proposed income mix targeted to various income ranges will not create a concentration of poverty, but will instead allow for the creation of a true mixed-income community.

Lack of Adequate
Representation: The
residents that live
immediately adjacent to
Bruce Monroe Park were
not represented on matters
related to the park that
were brought before the
ANC.

The Applicant has engaged in extensive community outreach. As shown on the list of community outreach meetings attached hereto as Exhibit C, the Applicant has met with adjacent impacted neighbors and stakeholders; presented to ANC 1A and 1B on multiple occasions; hosted and/or participated in public meetings and charettes during the master planning process, attended and engaged in discussions about the projects at meetings with local community groups such as the Georgia Avenue Community Development Task Force, Park View UNC, and the Luray Warder Neighborhood Association; actively participated in both closed and open Steering Committee meetings; engaged with the Park Morton residents

directly via their Resident Council and Relocation/Reentry Committee meetings; conducted one-on-one meetings with residents and neighbors upon request, and knocked on the doors of every dwelling that was accessible and located within 200 feet of both sites. As a result, there are more than 60 letters of support for the project in the record. Therefore, the Applicant has made substantial efforts to meet with neighbors to discuss the project and respond to their concerns.

## EXHIBIT A

# BALANCING THE DUAL PRIORITIES OF PROVIDING HOUSING AND AFFORDABLE HOUSING AND PRESERVING OPEN SPACE

The Comprehensive Plan describes the importance of open space, but also includes many policies that describe the need for, and importance of, increased housing and affordable housing in the District.

The Bruce Monroe Site has a short history of being used as a public park. The site previously housed the Bruce Monroe Public School, which was closed in 2008 and demolished in 2009. In response to community feedback, DMPED committed funds to improve the site as a temporary public park, with permanent improvements intended to be pursued in the future. *See* Building Permit and solicitation/award for the "interim" use of Bruce Monroe (Attachment A). Thus, although the Bruce Monroe site is presently used as a public park, it has not operated in this manner for long, and was never intended to remain in its current condition.

Following significant public outreach, DMPED recognized the desire for continued park and recreation space at Bruce Monroe. See, e.g. Notice of Public Meeting Regarding Surplus Resolution Pursuant to D.C. Official Code § 10-801. Prior to selecting Bruce Monroe as the "build first" site for Park Morton, DMPED confirmed that a reprogrammed and reconfigured park would be brought back and improved, and DMPED determined that the remaining portion of the site was most suitable for mixed-use development, and primarily mixed-income residential development. Id. at 3. The size and location of Bruce Monroe presents an opportunity to meet critical District priorities, particularly the need for affordable housing. Indeed, using public land for the creation of affordable housing "is one of the most effective strategies a municipality can use to leverage the creation and preservation of affordable housing." Id. at 4.

The Applicant's proposal to develop Bruce Monroe and Park Morton with 462 new housing units, including 147 public housing units and 155 affordable housing units, achieves the District's goal of providing new affordable housing. Moreover, the Applicant will preserve over 44,000 square feet of the Bruce Monroe site as a public park, plus an additional 9,000 square feet of the Park Morton site as public parks. Thus, the Applicant believes that is has achieved the proper balance between the District's critical needs for both housing and open space.

# I. <u>Consistency with the Land Use, Housing, and Mid-City Elements of the Comprehensive Plan</u>

The Comprehensive Plan "is a broad framework intended to guide future land use planning decisions for the District." *Tenley & Cleveland Park Emer. Comm. v. D.C. Bd. of Zoning Adjustment*, 550 A.2d 331, 337 (D.C. 1988). It has several purposes, including "[d]efin[ing] the requirements and aspirations of District residents, and accordingly influenc[ing] social, economic, and physical development" and "[a]ssist[ing] in the conservation, stabilization, and improvement of each neighborhood and community in the District." D.C. Code § 1-306.01(b)(1), (6).

The Comprehensive Plan, which includes the Future Land Use Map and the Generalized Policy Map, is not a code of compulsory requirements. 10-A DCMR § 226.1; *Durant I v. Dist. Of Columbia Zoning Comm'n*, 65 A.3d 1161, 1168 (D.C. 2013). Rather the Plan is "an

interpretative guide, which the Commission must consider holistically." *Durant I*, 65 A.3d at 1168; *cf. Tenley & Cleveland Park*, 550 A.2d at 338 ("Although the Plan serves as an important policy guide, its legal mandate is more limited. Except as provided by other law or the Plan itself, the District elements are advisory."). Accordingly, even if a PUD application arguably "conflicts with one or more individual policies associated with the Comprehensive Plan, this does not, in and of itself, preclude the Commission from concluding that the action would be consistent with the Comprehensive Plan as a whole." *Durant I*, 65 A.3d at 1168.

In this case, the proposed redevelopment of Bruce Monroe with a new apartment house, senior building, and townhomes, is consistent with the Comprehensive Plan (*see* Exhibit 35B), including the Mid-City Area Element of the Comprehensive Plan, as well as the District's priorities for balancing the need for open space with the equally important goal of developing housing, particularly mixed-income housing, in all areas of the city.

#### A. Land Use Element

The Land Use Element of the Comprehensive Plan specifically describes the balancing of priorities that must take place in order to accommodate a multiplicity of land uses within the boundaries of the District of Columbia. 10A DCMR § 300.1. The Land Use Element provides that land use policies "must ensure that all neighborhoods have adequate access to commercial services, parks, educational and cultural facilities, and sufficient housing opportunities while protecting their rich historic and cultural legacies." 10A DCMR § 309.1 (emphasis added). Because the Land Use Element integrates the policies and objectives of all the other District Elements, "it should be given greater weight than the other elements as competing policies in different elements are balanced." 10A DCMR § 300.3 (emphasis added).

When balancing the need to provide new housing and affordable housing with the competing need to preserve public open space, the Land Use Element sites a number of policies that specifically aim to do both, as follows:

- Policy LU-1.2.1: Reuse of Large Publicly-Owned Sites Recognize the potential for large, government-owned properties to supply needed community services, create local housing and employment opportunities, remove barriers between neighborhoods, provide large and significant new parks, enhance waterfront access, and improve and stabilize the city's neighborhoods. 10A DCMR § 305.5 (emphasis added).
- Policy LU-1.2.5: Public Benefit Uses on Large Sites Given the significant leverage the
  District has in redeveloping properties which it owns, include appropriate public benefit
  uses on such sites if and when they are reused. Examples of such uses are affordable
  housing, new parks and open spaces, health care and civic facilities, public educational
  facilities, and other public facilities. 10A DCMR § 305.10 (emphasis added)
- Policy LU-2.1.3: Conserving, Enhancing, and Revitalizing Neighborhoods Recognize the importance of balancing goals to increase the housing supply and expand neighborhood commerce with parallel goals to protect neighborhood character, preserve historic resources, and restore the environment. The overarching goal to "create"

successful neighborhoods "in all parts of the city requires an emphasis on conservation in some neighborhoods and revitalization in others. 10A DCMR § 309.8.

As described in detail below, the Applicant proposes to develop the northern portion of the Bruce Monroe site with mixed-income housing and affordable housing, while allowing the southern portion of the site to be maintained as a public park to be developed separately and in coordination with DMPED, other applicable District agencies, the ANC, and other community stakeholders. Doing so meets the District's dual goals of building new housing while ensuring the provisions of adequate parkland and open space.

#### B. Housing Element

The Housing Element of the Comprehensive Plan also provides specific guidance and policies for ensuring the production of quality housing affordability as follows:

- Policy H-1.2.1: Affordable Housing Production as a Civic Priority Establish the production of housing for low and moderate income households as a major civic priority, to be supported through public programs that stimulate affordable housing production and rehabilitation throughout the city. 10A DCMR § 504.6 (emphasis added).
- Policy H-1.2.3: Mixed Income Housing Focus investment strategies and affordable housing programs to distribute mixed income housing more equitably across the entire city, taking steps to avoid further concentration of poverty within areas of the city that already have substantial affordable housing. 10A DCMR § 504.8 (emphasis added).
- Policy H-1.2.5: Workforce Housing In addition to programs targeting persons of very low and extremely low incomes, develop and implement programs that meet the housing needs of teachers, fire fighters, police officers, nurses, city workers, and others in the public service professions with wages insufficient to afford market-rate housing in the city. 10A DCMR § 504.12 (emphasis added).
- Policy H-1.3.1: Housing for Families Provide a larger number of housing units for families with children by encouraging new and retaining existing single family homes, duplexes, row houses, and three- and four-bedroom apartments. 10A DCMR § 505.6
- Policy H-1.4.4: Public Housing Renovation Continue efforts to transform distressed public and assisted housing projects into viable mixed-income neighborhoods, providing one-for-one replacement within the District of Columbia of any public housing units that are removed. Target such efforts to locations where private sector development interest can be leveraged to assist in revitalization. 10A DCMR § 506.10 (emphasis added).
- Action H-1.4.A: Renovation and Rehabilitation of Public Housing Continue federal and local programs to rehabilitate and rebuild the District's public housing units, including but not limited to ... the District-sponsored New Communities program. 10A DCMR § 506.13 (emphasis added).

The proposed redevelopment of the Bruce Monroe and Park Morton sites is a direct response to the goals and policies set forth in the Housing Element and the District's major civic priority of establishing housing for low and moderate income households. Of the 273 total units to be developed at Bruce Monroe, 90 units will be public housing replacement units, 111 will be workforce affordable units reserved for households earning up to 60% of the AMI, and 72 units will be market rate units. Of the 189 total units to be developed at Park Morton, 57 units will be public housing replacement units, 44 will be workforce affordable units reserved for households earning up to 60% of the AMI, and 88 will be market rate units. Thus, the combined development will result in 147 public housing replacement units (32%), 155 workforce affordable units (33%), and 160 market rate units (35%). Moreover, of the 462 total housing units developed at the two sites, 40% will be two-, three- and four-bedroom units, and 76 units will be reserved for seniors.

Development of the two sites together also advances the District's goal of transforming distressed public housing projects into viable mixed-income neighborhoods. The project provides the one-for-one replacement of the Park Morton public housing units by leveraging private sector support to assist in revitalization. The project is also part of the New Communities Initiative, which the Comprehensive Plan specifically highlights as a program that should be supported in order to rehabilitate and rebuild the city's public housing units. *See* Action H-1.4.A.

Furthermore, the Housing Element sets forth specific policies to provide housing for seniors, including *Policy H-4.2.2: Housing Choice for Seniors*, which states: "Provide a wide variety of affordable housing choices for the District's seniors, taking into account the income range and health-care needs of this population. Recognize the coming growth in the senior population so that the production and rehabilitation of publicly-assisted senior housing that meets universal design standards becomes a major governmental priority..." 10A DCMR § 516.8 (emphasis added). Redevelopment of Bruce Monroe includes an entire building devoted to affordable housing for seniors. Thus, this portion of the project specifically advances the District's goal of providing senior housing that takes into account various income ranges and abilities.

#### C. Mid-City Area Element

The Comprehensive Plan sets forth guidelines in its Area Elements, which focus on issues that are unique to particular parts of the District. Competing land uses, policies, and goals also exist in the Area Elements, and are intended to be "general in nature and do not prescribe specific uses or design details;" rather, they are "intended to provide a sense of local priorities and to recognize the different dynamics at work in each part of the city." 10A DCMR § 104.6.

The Bruce Monroe and Park Morton sites are located in the Mid-City Area Element. Issues that are relevant to the Mid-City Area "must be addressed to protect the quality of life, balance growth and conservation, and provide economic opportunity and stability for all members of the community." 10A DCMR § 2000.10. The Mid-City Element notes the importance of parkland and neighborhood open space (*see, e.g.* 10A DCMR § 2000.8, stating that the area has a "severe shortage of parkland. As the densest part of the city, and one with many young children, recreational needs are among the highest in the city. Most of the area's parks lack the land and amenities to meet these needs." *See also* 10A DCMR § 2007.2(e) and

(j)). Simultaneously, the Mid-City Element also stresses the dire need for new housing opportunities for all income levels (*see*, *e.g.* 10A DCMR § 2007.2, stating that "housing opportunities should be increased for people at all income levels so that Mid-City can remain a diverse neighborhood..." *See also Policy MC-1.1.7: Protection of Affordable Housing*: "[s]trive to retain the character of Mid-City as a mixed income community by protecting the area's existing stock of affordable housing units and promoting the construction of new affordable units").

The Mid-City Element specifically references redevelopment of the Park Morton site with new public housing, affordable housing, and market-rate housing opportunities through *Action MC-2.1.D: Park Morton New Community*, which states: "[p]ursue redevelopment of Park Morton as a "new community", replacing the existing public housing development with an equivalent number of new public housing units, plus new market-rate and "workforce" housing units, to create a new mixed income community. Consider implementing this recommendation in tandem with plans for the reuse of public land on Spring Road. Ensure that every effort possible is made to avoid permanent displacement of residents if this action is followed. 10A DCMR § 2011.12.

Based on the variety of priorities in the Mid-City Area Element, the Applicant proposes to redevelop a portion of the Bruce Monroe site with replacement, "build-first" Park Morton public housing units and with senior, workforce affordable, and market rate units. The remaining 44,000 square feet of land area directly adjacent to the proposed buildings will be developed as a public park separately and in coordination with DMPED, other applicable District agencies, the ANC, and other community stakeholders.

The portion of the Bruce Monroe site that will be developed as a public park is owned and controlled by the District. The Bruce Monroe Surplus Declaration and Approval Resolution of 2016, and the Bruce Monroe Disposition Approval Resolution of 2016, included as <a href="Attachment B">Attachment B</a>, state that the District will retain a portion of the Bruce Monroe site consisting of approximately 44,404 square feet of land area for a public park or other public uses. In declaring the portion of the Bruce Monroe site to be developed as surplus, the District determined that the best use of the site would be for a "vibrant mixed-use development where residents have quality affordable housing options, economic opportunities, and access to appropriate human services in a manner consistent with the [New Communities Initiative] guiding principles," while the remaining portion of the site not included in the disposition to the Applicant would be dedicated as a permanent community amenity for the public to enjoy. See Letter from Mayor Muriel Bowser to Council Chairman Mendelson, dated September 16, 2016 and included in <a href="Attachment C">Attachment C</a>.

# III. Consistency with the Georgia Avenue – Petworth Metro Station Area and Corridor Plan Revitalization Strategy

The Comprehensive Plan requires zoning to be "interpreted in conjunction with...approved Small Area Plans" (10A DCMR § 266.1(d)) and the Zoning Regulations further require consistency with "other adopted public policies and active programs related to the subject site." See 11 DCMR § 2403.4. Small area policies appear in "separately bound Small Area Plans for particular neighborhoods and business districts. As specified in the city's municipal code,

Small Area Plans provide supplemental guidance to the Comprehensive Plan and are not part of the legislatively adopted document." 10A DCMR § 104.2.

The Bruce Monroe and Park Morton sites are located within the Georgia Avenue – Petworth Metro Station Area and Corridor Plan Revitalization Strategy (the "Strategy Plan"). Similar to the Comprehensive Plan, the Strategy Plan discusses the importance of balancing development priorities, which include "the critical need to preserve and create affordable housing" (p. 17) and the development of "some form of public green space or civic space as new redevelopment projects are constructed" (p. 27). Although the Strategy Plan notes the need for green space, it repeatedly emphasizes the need for quality housing and affordable housing.

For example, the Strategy Plan encourages "a mix of residential development along [the Georgia Avenue] corridor... [that] should be targeted in blocks that have high vacancies and/or underutilized properties" (p. 23). In order to ensure that existing residents receive opportunities to acquire affordable housing, the Strategy Plan aims to create a "vibrant, mixed income community, as well as potentially mak[ing] a significant contribution to providing housing for District of Columbia's working families" (p. 25). The Strategy Plan strives to advance diversification of the housing stock by "encouraging redevelopment opportunities with multifamily buildings for families [and] senior citizens," and to increase affordability by "encouraging development opportunities with a variety of housing types" (p. 27).

The Strategy Plan notes that the Park Morton site "contains poor physical layout and design. The existing suburban-style physical design contributes to the lack of safety and adds to a visible exclusion from the surrounding community. It also lacks the private space, which leads to attracting and fostering negative activity in and around the corridor" (p. 34). The Strategy Plan also references a "lack of public land for new development" since the "majority of lots are small and privately held" (pp. 34, 36).

When taken together, the Comprehensive Plan and the Strategy Plan both point to the need for significant new housing and affordable housing, particularly along the Georgia Avenue corridor, in addition to the conservation and preservation of park space. Consistent with these competing priorities, the Applicant proposed redevelopment of Bruce Monroe will result in much-need new housing, and will leave available over 44,000 square feet of land area devoted to a future public park.

## **ATTACHMENT A**

#### Department of Consumer and Regulatory Affairs

Permit Operations Division 1400 4th Street SW Washington DC 20024 Tel. (202) 442 - 4589 Fax (202) 442 - 4862



#### **BUILDING PERMIT**

THIS PERMIT MUST. ALWAYS BE CONSPICUOUSLY DISPLAYED AT THE ADDRESS OF WORK UNTIL WORK IS COMPLETED AND APPROVED

Jesus Date: 06/01/2010

Address of Project:					Zone:	Ward:	Square:	lo.#.	Lot
3012 GEORGIA AVE NW						vvaro:		Sumx	
					C-2-A	1 1	2890		0849
Description Of Work:							1 5	-	
PHASE I CONSTRUCTION OF BE	RUCE MONROE IN	ITERIM PARK ON THE RA	AZED SITE OF	THE FOR	RMER BRUCE	MONROE E	LEMENTR	AY	1
						187	- 4	21.00	1
				1					- 1
	3					. 4		100	No at
					4-4	3	1	7 3 3	
					1 41	- (0	FOMIT FE		-
Permission Is Hereby Granted To:	4:-2	Owner Address:			11.		ERMIT FEI	=	
District Of Columbia	5.74	SUITE 307 1350 PENNSYLVANIA	AVE NW	3	නක්වි රාධ		\$1	0,680.00	) 1
Permit Type:	Existing Use	1		Propos	ed Use:				Plans:
Alteration and Repair	Other (Spec	ify)		Other (	Specify)		1	1	res .
Agent Name:	Agent Address:		Existing Dwell	100	oposed	No. of St	ories:	Floor(s)	
Quinten Washington	1025 conn ave, wash, DC 2000		Units <sup>a</sup>	Dv	vell Units: 0	0		Involved:	
Conditions/ Restrictions.	h-						T T	, New	
							a 1, 1		
The filing fee of \$5015 is deferred (due		of CFO to sign on MOU with	DCPS).				1.	i .	
Interim Park use with 13 narking space		* 37				(+)			
Interim Park use with 13 parking space	a the separate of			22.1			4 1	197	*
Interim Park use with 13 parking space. This Permit Expires if no Construction	is Started Within 1	Year or if the Inspection is	Over 1 Year.				(3) (4)		
This Permit Expires if no Construction	he Current Building	Codes And Zoning Regulat	tions;		124.5				
This Permit Expires if no Construction All Construction Done According To T As a condition precedent to th	he Current Building	Codes And Zoning Regular	tions; agrees to con						
This Permit Expires if no Construction All Construction Done According To T As a condition precedent to the the work authorized hereby in with all applicable laws and re-	he Current Building e issuance of t accordance with gulations of the	Codes And Zoning Regular his permit, the owner the approved applicati District of Columbia.	tions; agrees to con on and plans The District of	on file	with the C	district Gov	ernment a ster upon	the prope	cordance erty and
This Permit Expires if no Construction All Construction Done According To T As a condition precedent to the the work authorized hereby in with all applicable laws and re- to inspect all work authorized	he Current Building e issuance of t accordance with gulations of the by this permit	his permit, the owner the approved applicate District of Columbia. I and to require any	tions; agrees to con on and plans The District of change in cor	on file Columb astruction	with the Cools has the may	district Goveright to or be neces	ernment a ster upon ssary to	the prope	cordance erty and impliance
This Permit Expires if no Construction All Construction Done According To T As a condition precedent to the the work authorized hereby in with all applicable laws and re- to inspect all work authorized with the permit and with all one(1) year of the date appear	the Current Bullding e issuance of the accordance with gulations of the by this permit the applicable ing on this per	codes And Zoning Regular this permit, the owner the approved applicate District of Columbia. I and to require any regulations of the District mit or the permit is	agrees to con on and plans The District of change in cor ict of Columb	on file Columb struction is. Wor	with the Cool has the which may keep authorized	district Gov right to en be neces under this	ernment a ster upon ssary to s Permit	the prope ensure co must star	cordance erty and empliance t within
This Permit Expires if no Construction All Construction Done According To T As a condition precedent to the the work authorized hereby in with all applicable laws and re- to inspect all work authorized with the permit and with all	the Current Bullding e issuance of the accordance with gulations of the by this permit the applicable ing on this per	codes And Zoning Regular this permit, the owner the approved applicate District of Columbia. I and to require any regulations of the District mit or the permit is	agrees to con on and plans The District of change in cor ict of Columb	on file Columb struction is. Wor	with the Cool has the which may keep authorized	district Gov right to en be neces under this	ernment a ster upon ssary to s Permit	the prope ensure co must star	cordance erty and empliance t within
This Permit Expires if no Construction All Construction Done According To T As a condition precedent to the the work authorized hereby in with all applicable laws and re- to inspect all work authorized with the permit and with all one(1) year of the date appear	the Current Bullding e issuance of the accordance with gulations of the by this permit the applicable ing on this per	codes And Zoning Regular this permit, the owner the approved applicate District of Columbia. I and to require any regulations of the District mit or the permit is	agrees to con on and plans The District of change in cor ict of Columb	on file Columb struction is. Wor	with the Cool has the which may keep authorized	district Gov right to en be neces under this	ernment a ster upon ssary to s Permit	the prope ensure co must star	cordance erty and empliance t within
This Permit Expires if no Construction All Construction Done According To T As a condition precedent to the the work authorized hereby in with all applicable laws and re- to inspect all work authorized with the permit and with all one(1) year of the date appear must be made within six months of the	the Current Building e issuance of to accordance with gulations of the by this permit the applicable of ing on this per e date appearing on	his permit, the owner the approved applicate District of Columbia. I and to require any regulations of the Distr mit or the permit is this permit.  Permit Clerk	agrees to con on and plans The District of change in cor ict of Columb	on file Columb struction is. Wor	with the Cool has the which may keep authorized	district Gov right to en be neces under this	ernment a ster upon ssary to s Permit	the prope ensure co must star	cordance erty and empliance t within



# Order No: PO335148 -DMPED BRUCE MONROE IP PHASE I-CONSTRUCTION MGMT

Issued on Fri, 16 Jul, 2010

Supplier:

LANCE BAILEY & ASSOCIATES INC 7961 EASTERN AVE SUITE 200 SILVER SPRING, MD 20910 United States Phone: 1301.565.2283

Fax: 1

Contact: LANCE BAILEY

Ship To:

Deputy Mayor for Planning and Economic Development 1350 Pennsylvania Ave NW Suite 317 Washington, DC 20002 United States

Deliver To: Sheila Cuthrell Bill To:

Deputy Mayor for Planning and Economic Development 1100 4th Street, SW Suite E450 Washington, DC 20024 United States

Phone: 1202-442-6934

Item	Description	Part Number	Unit	Qty	Need By	Unit Price	Extended Amount
1	The contractor shall provide construction		each	566,671	Fri, 16 Jul, 2010	\$1.00USD	\$566,671.00USD

The contractor shall provide construction management services for the interim use Phase I project at Bruce Monroe as per contract number AWC-C-95826-07-500-L

If used in conjunction with a contract award, purchase order is placed in accordance with all provisions of Contract Number: AWC-C-95826-07-500-LB/TO # DCEB-DMPED-10-TO-BRUCMONPARK-LB Bill To Contact: LaShawn VanHorne

Requester: Sheila Cuthrell

Form:

Delivery Date: Fri, 16 Jul, 2010

PR No.: RQ702316

Total	\$566,671.00USD

#### Comments

- COMMENT by aribasystem on Friday, July 16, 2010 at 4:13 PM

  ALL INVOICES SHALL BE SUBMITTED TO THE 'BILL TO' ADDRESS INDICATED ON THIS PURCHASE ORDER. INVOICES SHALL INCLUDE THE PURCHASE ORDER NUMBER, CONTRACT NUMBER (IF APPLICABLE), CONTRACTOR'S NAME AND ADDRESS, INVOICE DATE, QUANTITY AND DESCRIPTION OF GOOD(S) OR SERVICE(S) FOR WHICH PAYMENT IS BEING REQUESTED, REMITTANCE ADDRESS, AND CONTACT PERSON NAME AND PHONE NUMBER IF THERE IS A PROBLEM WITH THE INVOICE. INVOICES FOR QUANTITIES OR AMOUNTS GREATER THAN WHAT IS STATED ON THE PURCHASE ORDER WILL BE REJECTED. FAILURE TO FOLLOW THESE INSTRUCTIONS MAY RESULT IN DELAYS IN PAYMENT. (aribasystem, Fri, 16 Jul, 2010)
- COMMENT by aribasystem on Friday, July 16, 2010 at 4:13 PM
   FOB is Destination unless specified otherwise (aribasystem, Fri, 16 Jul, 2010)
- COMMENT by aribasystem on Friday, July 16, 2010 at 4:13 PM
   \*\*\*\*\*\*GOVERNMENT OF THE DISTRICT OF COLUMBIA STANDARD CONTRACT PROVISIONS FOR USE WITH THE DISTRICT OF COLUMBIA GOVERNMENT SUPPLY AND SERVICES CONTRACTS ARE HEREBY INCORPORATED BY REFERENCE, WWW.OCP.DC.GOV\*\*\*\*\*\* (aribasystem, Fri, 16 Jul, 2010)

AN	ENDMENT OF SOLICITA	ATION/MODIF	ICATION O	F CON	TRACT	1. Contr	act Nu	mber	Page of	Pages
						AWC-C LB/TO : DMPED BRUCM	DCE		1	2
2. A	mendment/Modification Number		3. Effective Date	)	4. Requisition	on/Purcha	ase Re	quest	5. Solicitation	n
002			See Box 16C		RQ702316				Construction Services at Monroe Par	Bruce
6. <b>is</b>	sued By:		Code			7. A	dminis	tered By (	if other than li	ne 6)
OF CO 202 Wa	VERNNMENT OF THE DISTR FICE OF THE DEPUTY MAYONTRACTS AND PROCUREMING 5 M Street NW, Suite 600 Shington, DC 20036 Tame and Address of Contractor (No. S	OR FOR PLANNI ENT	NG & DEV (D	•			1		ndment of Sol	icitation
796 Silv 301	ice Bailey & Associates, Inc. 1 Eastern Avenue, Suite 200 er Spring, MD 20910 -565-2283 * 301-565-2287 Fax IN: 52-1855944						x	10A. Mod Contract/	d (See Item 1  diffication of Order:	
	Code	<del></del>	Faci	124.			4		ed (See Item	
Offermett each YOL HO offer solid	above numbered solicitation is amend rs must acknowledge receipt of this an nods: (a) By completing Items 8 and 15 acopy of the offer submitted; or (c) By JR ACKNOWLEDGEMENT TO BUR AND DATE SPECIFIED MAY already submitted, such change may ditation and this amendment, and is received.	nendment prior to the 5, and returning separate letter or fax to E RECEIVED AT TRESULT IN REJECT be made by letter or facilities and the open serviced prior to the open serviced	14. The hour and hour and date sp copies of th which includes a THE PLACE DE CTION OF YOU ax, provided each	d date specedified in the amendment of the specified in t	he solicitation sent: or (b) By to the solicita ED FOR TH R. If by virtu elegram mak	n or as any acknowledge and	nender ledging amend EIPT ( amen	is extended, by one of receipt of iment num OF OFFE denent you	ed. Is not end for the following this amendment in the same of the	g nent on RE OF TO THE
12.	Accounting and Appropriation Data (if i									
		S ITEM APPLIES ON MODIFIES THE CON								<u> </u>
	A. This change order is issued pursua Clause 15, District of Columbia Stand no. in item 10A	ard Contract Provision	ns for Goods/Ser							cVarder
	B. The above numbered contract/orded date, etc.) set forth in item 14.			ve changes	s (such as ch	nanges in	paying	office, ap	propriation	
	C. This supplemental agreement is en									
-	D. Other (Specify type of modification									tions.
E. I	MPORTANT: Cont	ractor 🗌 is not, 🛛	is required to sig	on this doc	ument and r	eturn <u>2</u>	_ copie	es to the is	suing office.	

End of Page 1, Continue on Page 2

AMENDMEN	T OF SOLICITATION/MODIF	CATION OF CONTRACT Contract Number	Page of	Pages
Amendment/Modific 002		AWC-C-95826-07-500- LB/TO # DCEB- DMPED-10-C- BRUCMONPARK-LB	2	2
4. Description of a	mendment/modification (Organized by UCF	ection headings, including solicitation/contract subject matter where	e feasible.)	
The purpose of	this modification is to:			
i. Add ad	ditional funding for the facilitation of	construction management services during Phase I of	the Bruc	e
Monroe	Park project.			
2. Funding	shall be added in the amount of \$5	6,671.00 for the following items:		
Change	order Number Task	<u>Amount</u>		
N/A	Add'l. Design Fee	\$ 3,000.00		
4	Parking Lot/Aspha			
5	Landscaping	\$268,075.00		
6-9	Misc. project task	\$ 52,665.00		
N/A	LBA Mgmt. costs	<u>\$ 5,581.00</u>		
Total:		\$566,671.00		
RECAP:				
Option Yr. 3 Ac Mod. 1	tivities (05-30-10 through one year) \$ 26,200.00			
Mod. 1 Mod. 2	\$ 26,200.00 \$566,671.00			
Total:	\$592,871.00			
		ntract shall remain unchanged.		
xcept as provided	nerein, all terms and conditions of the docum	nt referenced in Item (9A or 10A) remain unchanged and in full for	ce and effe	ict
5A. Name and Title	of Signer (Type or print)	16A. Name of Contracting Officer	200	
ANSAR F	I.BURNEY AIA, NCARB, PRI	Jacque McDonald, CPPO, CPPB, MBA, MS	ST.	
5B. Name of Contr	actore bailey & Associates, Inc. 1	C. Date Signed 16B. District of Ohumbian MPED	16C. D	ate Signe
		2/10/2011	- 1-	16-10
(Sign	alute of Person authorized to sign)	Signature of Contracting Office	er)	10 10
	1	//		

## **ATTACHMENT B**

Chairman Phil Mendelson at the request of the Mayor

4 5

3

1 2

6

7

8

9

10 11

12 13

14

15

16 17

18

19

20

23

21

Sec. 2. Findings.

22 (a) The former Bruce Monroe School is located at 3012 Georgia Avenue.

Resolution of 2016".

24 Monroe"), and consists of a total of approximately 121.825 square feet of land, which is

comprised of approximately 44.404 square feet of land that will be reserved by the

25 26 District for parks and other public uses, as determined by the Mayor, and the remaining

27 approximately 77.421 square feet of land (the "Property). The Bruce Monroe site

28 currently consists of (i) an interim use public park, improved with recreational amenities,

29 and (ii) surface parking spaces in the northwest corner.

30

31

32

(b)

The Property is no longer required for public purposes because the

A PROPOSED RESOLUTION

IN THE COUNCIL OF THE DISTRICT OF COLUMBIA

RESOLVED. BY THE COUNCIL OF THE DISTRICT OF COLUMBIA. that

To declare and approve as surplus the District-owned real property, located at 3012 Georgia Avenue. N.W., a portion of the former Bruce Monroe School.

this resolution may be cited as the "Bruce Monroe Surplus Declaration and Approval

N.W., known for taxation and assessment purposes as Lot 0849 in Square 2890 ("Bruce

prohibitive new construction. In addition, the District will retain a portion of the Bruce

Property's condition cannot viably accommodate a District agency use without cost

- 1 Monroe site for continued public use. The most pragmatic solution for activating the
- 2 Bruce Monroe site is to declare the Property surplus and dispose of the Property for
- 3 development.
- 4 (c) Pursuant to An Act Authorizing the sale of certain real estate in the
- 5 District of Columbia no longer required for public purposes ("Act"), approved August 5,
- 6 1939 (53 Stat. 1211; D.C. Official Code § 10-801 et seq.), D.C. Official Code 10-801 (a-
- 7 1)(4), a public hearing was held on March 21, 2016, at the Bruce Monroe Elementary at
- 8 Park View, 3560 Warder Street, N.W., regarding the finding that the Property is no
- 9 longer required for public purposes.
- Sec. 3. Pursuant to D.C. Official Code §10-801 (a-1), the Council determines that
- 11 the Property is no longer required for public purposes.
- Sec. 4. Fiscal impact statement.
- The Council adopts the attached fiscal impact statement as the fiscal impact
- statement required by section 602 (c)(3) of the District of Columbia Home Rule Act,
- 15 approved December 24, 1973 (87 Stat. 813; D.C. Official Code § 1-206.02 (c)(3)).
- 16 Sec. 5. Transmittal of resolution.
- 17 The Secretary to the Council shall transmit a copy of this resolution, upon its
- 18 adoption, to the Mayor.
- 19 Sec. 6. Effective date.
- This resolution shall take effect immediately.

Chairman Phil Mendelson at the request of the Mayor

4 5 6 7 8 A PROPOSED RESOLUTION 9 10 11 12 IN THE COUNCIL OF THE DISTRICT OF COLUMBIA 13 14 15 16 To approve the disposition of District-owned real property located at 3012 Georgia

Avenue, N.W., a portion of the site of the former Bruce Monroe School.

19 RESOLVED, BY THE COUNCIL OF THE DISTRICT OF COLUMBIA, that
20 this resolution may be cited as the "Bruce Monroe Disposition Approval Resolution of
21 2016".

Sec. 2. Definitions.

1 2

3

17

18

- For the purposes of this resolution, the term:
- 24 (1) "Bruce Monroe" means the site of the former Bruce Monroe School.
- located at 3012 Georgia Avenue, N.W., and known for taxation and assessment purposes
- 26 as Lot 0849 in Square 2890.
- 27 (2) "Certified Business Enterprise" means a business enterprise or joint
- venture certified pursuant to the Small. Local and Disadvantaged Business Enterprise
- 29 Development and Assistance Act of 2005, effective October 20, 2005 (D.C. Law 16-33:
- 30 D.C. Official Code § 2-218.01 *et seq.*).
- 31 (3) "First Source Agreement" means an agreement with the District governing
- certain obligations of the Developer pursuant to section 4 of the First Source

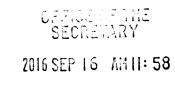
- 1 Employment Agreement Act of 1984, effective June 29, 1984 (D.C. Law 5-93; D.C.
- 2 Official Code § 2-219.03), and Mayor's Order 83-265, dated November 9, 1983,
- 3 regarding job creation and employment generated as a result of the construction on the
- 4 Property.
- 5 (4) "Property" means that portion of the Bruce Monroe site that consists of
- 6 approximately 77, 421 square feet and is planned for future development, as may be
- 7 further defined by the Mayor.
- 8 Sec. 3. Findings.
- 9 (a) The developer of the Property shall be Park View Community Partners,
- 10 LLC, with a business address of c/o The Community Builders, Inc., 1003 K Street NW,
- 11 Suite 700, Washington, DC 20001, comprised of The Community Builders, Inc., with a
- business address of 1003 K Street NW, Suite 700, Washington, DC 20001, or its
- successors, or one of its affiliates or assignees, and Dantes Partners, LLC, 701 Lamont St
- 14 NW # 11, Washington, DC 20010, or its successors, or one of its affiliates or assignees
- approved by the Mayor (collectively, the "Developer").
- 16 (b) The Bruce Monroe site consists of the following: (i) an interim use public
- 17 park, improved with recreational amenities, and (ii) surface parking spaces in the
- northwest corner. The Property is approximately 77,421 square feet of the Bruce Monroe
- 19 site.
- 20 (c) The intended use of the Property is a mixed-use development providing
- 21 for affordable housing, residential market rate housing, commercial or community
- amenities space and any ancillary uses allowed under applicable law, and as further
- described in the term sheet submitted with this resolution (the "Project"). Additionally, a

- 1 portion of the Bruce Monroe site will be retained by the District of Columbia
- 2 Government, as determined by the Mayor, and the proposed uses will include
- 3 approximately 44,404 square feet of land area devoted to a park or other public uses.
- 4 (d) Developer will comply with the requirements of the "Disposition of
- 5 District Land for Affordable Housing Amendment Act of 2014," effective November 27,
- 6 2014 (D.C. Law 20-193; D.C. Official Code § 10-801(a-3)) dedicating 30% of all multi-
- 7 family units as affordable housing units.
- 8 (e) Developer shall enter into an agreement that shall require Developer to, at
- 9 a minimum, contract with Certified Business Enterprises for at least 35% of the contract
- dollar volume of the Project, and shall require in accordance with D.C. Official Code § 2-
- 218.49a, at least 20% of the equity and 20% development participation of Certified
- 12 Business Enterprises.
- 13 (f) Developer shall enter into a First Source Agreement with the District that
- shall govern certain obligations of the Developer pursuant to D.C. Official Code § 2-
- 15 219.03 and Mayor's Order 83-265 (November 9, 1983) regarding job creation and
- employment as a result of the construction on the Property.
- 17 (g) Pursuant to An Act Authorizing the sale of certain real estate in the
- 18 District of Columbia no longer required for public purposes ("Act"), approved August 5,
- 19 1939 (53 Stat. 1211; D.C. Official Code § 10-801 et seq.), the proposed method of
- disposition is a lease of greater than 20 years under D.C. Official Code § 10-
- 21 801(b)(8)(C), as further described in the documents submitted with this resolution.
- 22 (h) All documents that are submitted with this resolution pursuant to D.C.
- Official Code § 10-801(b-1) shall be consistent with the executed Memorandum of

- 1 Understanding or term sheet transmitted to the Council pursuant to D.C. Official Code §
- 2 10-801(b-1)(2).
- 3 Sec. 4. Approval of disposition.
- 4 (a) Pursuant to the Act the Mayor transmitted to the Council a request for
- 5 approval of the disposition of the Property to the Developer.
- 6 (b) The Council approves the disposition of the Property.
- 7 Sec. 5. Fiscal impact statement.
- The Council adopts the fiscal impact statement in the committee report as the
- 9 fiscal impact statement required by section 602 (c)(3) of the District of Columbia Home
- 10 Rule Act, approved December 24, 1973 (87 Stat. 813; D.C. Official Code § 1-206.02
- 11 (c)(3)).
- Sec. 6. Transmittal of resolution.
- The Secretary to the Council shall transmit a copy of this resolution, upon its
- 14 adoption, to the Mayor.
- Sec. 7. Effective date.
- This resolution shall take effect immediately.

#### **ATTACHMENT C**





MURIEL BOWSER

于 16 20%

The Honorable Phil Mendelson Chairman Council of the District of Columbia 1350 Pennsylvania Avenue, N.W., Suite 504 Washington, D.C. 20004

#### Dear Chairman Mendelson:

Enclosed for consideration by the Council of the District of Columbia are proposed resolutions entitled the "Bruce Monroe Surplus Declaration and Approval Resolution of 2016" and the "Bruce Monroe Disposition Approval Resolution of 2016"

These proposed resolutions will declare District owned real property located at 3012 Georgia Avenue, N.W., a portion of the Bruce Monroe site that consists of approximately 77, 421 square feet ("Property") as no longer required for public purposes and approve its disposition pursuant to D.C. Official Code §10-801.

The District acquired the property in 1969 through eminent domain to build a public school. Prior to this, the area fronting Georgia Avenue was commercial use. The District constructed the Bruce-Monroe Elementary School, which opened in 1973 and operated until 2008. In 2008, Bruce Monroe Elementary was closed by the District of Columbia Public Schools, as part of its citywide consolidation and closure of public schools that were either under-enrolled and/or approaching physical obsolescence. In 2009, the Department of Real Estate Services released a Request for Offers ("RFO") pursuant to the Landrieu Act, to provide an opportunity for charter schools to bid on the site. No bids were received. After the RFO process closed, oversight of the property was turned over to the Office of the Deputy Mayor for Planning and Economic Development ("DMPED"). In 2010, DMPED issued a solicitation for the long-term use of the site, and received one response, but did not award development rights. Since 2010, the site has served as an interim, temporary public park space, but does not operate as a Department of Parks and Recreation ("DPR") facility and the grounds are not regularly maintained.

In 2014, the District of Columbia Housing Authority, in partnership with DMPED, issued a solicitation for the redevelopment of the Park Morton public housing site as part of the New Communities Initiative ("NCI"). Park View Community Partners, comprised of The Community Builders, Inc., and Dantes Partners, L.L.C., (collectively, the "Developer") was selected the Master Developer on November 12,

2014. NCI aims to revitalize severely distressed subsidized housing, and redevelop communities plagued with concentrated poverty, high crime, and economic segregation.

The project will provide replacement public housing units, much needed additional affordable housing units, market-rate units, and commercial or community space. As part of the redevelopment of Park Morton, the Property will also be developed in furtherance of NCI objectives, including the Build First strategy to prevent resident neighborhood displacement. The current development plan for the Property contemplates creating 273 residential units, of which 90 will be replacement public housing units, and 72 market rate residential units. In addition to the development of the Property, the District will retain a portion of the Bruce Monroe site consisting of approximately 44,404 square feet of land area for a public park or other public uses.

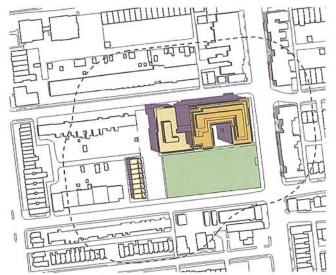
Approval of the proposed resolutions will declare surplus and allow for the disposition of the Property to the Developer to redevelop the space into a vibrant mixed-used development where residents have quality affordable housing options, economic opportunities, and access to appropriate human services in a manner consistent with the NCI guiding principles.

As always, I am available to discuss any questions you may have regarding these proposed resolutions. I look forward to prompt and favorable consideration of them.

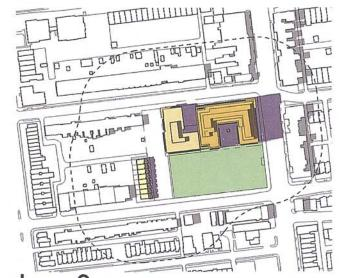
Sincerely

Muriel Bowse Enclosures

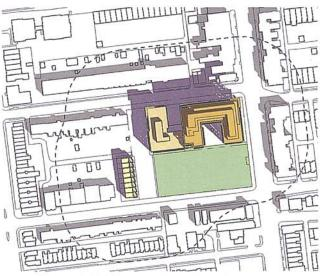
## EXHIBIT B



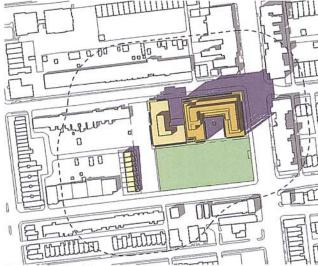
# June 10am



June 3pm
©2016 Torti Gallas Urban, Inc. | 1326 H Street NF. 2nd Floor, Washington, DC 20002 |202.232.3132



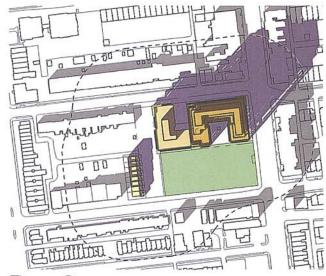
# March/Sept 10am



March/Sept 3pm



Dec 10am



Dec 3pm

11/21/16

## **EXHIBIT C**

#### 

	2015	
1	March 12th	Park Morton Resident Meeting (Intro of Development Team/Human Capital Update)
2	March 25th	Georgia Avenue Community Development Task Force
3	June 19th	Tour of DP/TCB Projects with Park Morton Residents
4	August 26th	Georgia Avenue Community Development Task Force
5	September 30th	Park Morton Resident Council Executive Committee Meeting
6	October 15th	Park Morton Resident Council
7	October 20th	Community Chew and Chat hosted by PMRC and GACDTF
8	October 22nd	Steering Committee Meeting
9	October 27th	Bruce Monroe Task Force (ANC 1A committee)
10	October 28th	Georgia Avenue Community Development Task Force
11	October 29th	Steering Committee Meeting
12	November 4th	Park View UNC Meeting (Mayor Bowser)
13	November 9th	Georgia Avenue Community Development Task Force
14	November 12th	ANC 1A
15	November 16th	Community Meeting
16	November 19th	Park Morton Resident Council
17	November 21 <sup>st</sup>	Luray Warder Neighborhood Association
18	November 22nd	Ward 1 Turkey Distribution at Park Morton
19	December 1 <sup>st</sup>	Design Workshop #1
20	December 7 <sup>th</sup>	ANC 1B Economic Development Committee
21	December 10 <sup>th</sup>	Steering Committee Meeting
22	December 12 <sup>th</sup>	Design Workshop #2
23	December 14th	Georgia Avenue Community Development Task Force
24	December 19th	Park Morton Holiday Party

#### 

·
Park Morton Resident Council (presentation)
Community Meeting and Master Plan Update
Park View UNC
Georgia Avenue Community Development Task Force
Steering Committee Meeting
GWU Women's Basketball Game/NCI Event
Steering Committee Meeting
Park Morton Resident Council (human capital discussion)
Park Morton Community Meetings and Public Outreach
11/28/2016

33 March 21 <sup>st</sup>	Bruce Monroe Surplus Meeting
34 March 24 <sup>th</sup>	Steering Committee Meeting
35 March 30 <sup>th</sup>	Joint ANC 1A/1B Discussion on Bruce Monroe Surplus
36 April 7 <sup>th</sup>	ANC 1B (Remarks/Q&A for Surplus Resolution Vote)
37 April 14 <sup>th</sup>	ANC 1A (Remarks/Q&A for Surplus Resolution Vote)
38 April 28 <sup>th</sup>	Steering Committee Meeting
39 May 2 <sup>nd</sup>	Joint ANC 1A/1B Discussion on Bruce Monroe Disposition
40 May 5 <sup>th</sup>	ANC 1B (Remarks/Q&A for Disposition Resolution Vote)
41 May 9 <sup>th</sup>	Park Morton Resident Council (design presentation & discussion)
42 May 11 <sup>th</sup>	ANC 1A (Remarks/Q&A for Disposition Resolution Vote)
43 May 26 <sup>th</sup>	Steering Committee Meeting
44 June 23 <sup>rd</sup>	Steering Committee Meeting
45 June 27th	ANC 1B Meeting (Presentation – Bruce Monroe & Park Morton PUD application)
46 July 13 <sup>th</sup>	ANC 1A Meeting (Presentation – Bruce Monroe & Park Morton PUD application)
47 July 28 <sup>th</sup>	Steering Committee Meeting (Public Meeting – Community Feedback to PUD application)
48 August 1st	ANC 1B Economic Development Committee Meeting
49 August 4 <sup>th</sup>	Park Morton Resident Council (relocation discussion)
50 August 6th	Georgia Avenue Community Review
51 August 25 <sup>th</sup>	Steering Committee Meeting
52 September 12th	ANC 1B Economic Development Committee Meeting
53 September 14th	ANC 1A Meeting (PUD Resolution Adopted)
54 September 15th	Park Morton Resident Council
55 Seotember 19th	Park Morton Relocation Committee
56 September 22nd	Steering Committee Meeting
57 September 28th	Georgia Avenue Community Development Task Force
58 October 6th	ANC 1B Meeting (PUD Resolution Adopted
59 October 20th	Park Morton Resident Council
60 October 27th 61 November 2nd	Steering Committee Meeting  Peak View LNC - yets for support letter
62 November 8th	Park View UNC - vote for support letter Park Morton Relocation Committee
63 November 17th	Steering Committee
64 November 19th	Lurary Warder Neighborhood Association
65 November 22nd	Ward 1 Turkey Distribution to Park Morton Residents
	-

Park Morton Community Meetings and Public Outreach 11/28/2016

Address		First Outreach Attempt	Second (	Outreach Attempt
	Date	Result	Date	Result
BRUCE MONROE 200'				
739 Irving St NW	11/13/2016, 1:00 - 5:00	Not Home - opposition sign	11/27/2016, 2:00 - 5:00 PM	
741 Irving St NW	11/13/2016, 1:00 - 5:00	Not Home - opposition sign	11/27/2016, 2:00 - 5:00 PM	not home
743 Irving St NW	11/13/2016, 1:00 - 5:00	opposition - see notes		10 经支持证券 10 10 10 10 10 10 10 10 10 10 10 10 10
745 Irving St NW	11/13/2016, 1:00 - 5:00	Not Home	11/27/2016, 2:00 - 5:00 PM	left flyer
747 Irving St NW	11/13/2016, 1:00 - 5:00	bad time	11/27/2016, 2:00 - 5:00 PM	not home; come after 6pm
749 Irving St NW	11/13/2016, 1:00 - 5:00	Not Home	11/27/2016, 2:00 - 5:00 PM	not home
751 Irving St NW	11/13/2016, 1:00 - 5:00	Does not want to be invovled	11/27/2016, 2:00 - 5:00 PM	
753 Irving St NW	11/13/2016, 1:00 - 5:00	Neutral - does not want to vocalize any position	11/27/2016, 2:00 - 5:00 PM	
755 Irving St NW	11/13/2016, 1:00 - 5:00	Not Home - opposition sign	11/27/2016, 2:00 - 5:00 PM	not home
757 Irving St NW	11/13/2016, 1:00 - 5:00	Not Home - opposition sign	11/27/2016, 2:00 - 5:00 PM	not home
759 Irving St NW	11/13/2016, 1:00 - 5:00	Opposition Sign - spoke with tenant	11/27/2016, 2:00 - 5:00 PM	
761 Irving St NW	11/13/2016, 1:00 - 5:00	Not Home - opposition sign	11/27/2016, 2:00 - 5:00 PM	Not Home - opposition sign
763 Irving St NW	11/13/2016, 1:00 - 5:00	Not Home - opposition sign	11/27/2016, 2:00 - 5:00 PM	Not Home - opposition sign
773 Irving St NW	11/13/2010, 1:00 5:00	not home	11/27/2016, 2:00 - 5:00 PM	The treme appearant sign
783 Irving St NW	11/13/2016, 1:00 - 5:00	Not Home	11/27/2016, 2:00 - 5:00 PM	not home
787 Irving St NW	11/13/2016, 1:00 - 5:00	can't figure out how to access	11/27/2016, 2:00 - 5:00 PM	good conversation with resident
3101 Sherman Avenue NW	11/13/2016, 1:00 - 5:00	Under Construction	11/2//2010, 2:00 3:00 / 11/	good conversation with resident
3111 Sherman Avenue NW	11/13/2016, 1:00 - 5:00	apartment building		
3115 Sherman Avenue NW	11/13/2016, 1:00 - 5:00	Opposition sign		STOP TO MINISTER OF
3119 Sherman Avenue NW	11/13/2016, 1:00 - 5:00	LT spoke with; wants more info	MORE TRANSPORTED TO SELECT	CINES TO CONTRACT OF CONTRACT
3121 Sherman Avenue NW	11/13/2016, 1:00 - 5:00	Opposition time - bad timing	Control of the control of	
	11/13/2016, 1:00 - 5:00	bad time; weekday best		
3123 Sherman Avenue NW	11/13/2016, 1:00 - 3:00	bad time; weekday best		
740 Kenyon St NW	11/13/2016, 1:00 - 5:00	Opposition	作为原则是国际	
736 Kenyon St NW	11/13/2016, 1:00 - 5:00	Not home		
734 Kenyon St NW	11/13/2016, 1:00 - 5:00	Not home		
	11/13/2016, 1:00 - 5:00	Not Home	· · · · · · · · · · · · · · · · · · ·	
732 Kenyon St NW	11/13/2016, 1:00 - 5:00	Not Home		
730 Kenyon St NW	11/13/2016, 1:00 - 5:00	Not Home		
728 Kenyon St NW	11/13/2016, 1:00 - 5:00	come back during a weekday		
726 Kenyon St NW	11/13/2016, 1:00 - 5:00	Not home		
724 Kenyon St NW	11/13/2016, 1:00 - 5:00	LT left card; wants to read and think about it		
720 Kenyon St NW	11/13/2016, 1:00 - 5:00	Not home		
718 Kenyon St NW	11/13/2016, 1:00 - 5:00	Not home		
716 Kenyon St NW	11/13/2016, 1:00 - 5:00	Not Home		
714a Kenyon St NW	11/13/2016, 1:00 - 5:00			
712 Kenyon St NW	11/13/2016, 1:00 - 5:00	Not interested in engaging		
708 Kenyon St NW	11/13/2016, 1:00 - 5:00	apartment building not home		+
717 Hobart Place NW, Apt A	11/27/2016, 2:00 - 5:00	not nome not home		1
717 Hobart Place NW, Apt B	11/27/2016, 2:00 - 5:00	Opposition		
725 Hobart Place NW	11/27/2016, 2:00 - 5:00		MANUFACTURE OF THE PARTY OF THE	
727 Hobart Place NW	11/27/2016, 2:00 - 5:00	Church Property  Apartment building (with opposition sign)		
733 Hobart Place NW				-
739 Hobart Place NW	11/27/2016, 2:00 - 5:00	Not Home		
741 Hobart Place NW	11/27/2016, 2:00 - 5:00	Not Home		
743 Hobart Place NW	11/27/2016, 2:00 - 5:00	Opposition - wants another school put on site		
745 Hobart Place NW	11/27/2016, 2:00 - 5:00	Glad to be informed but does not want to sign a letter		
747 Hobart Place NW	11/27/2016, 2:00 - 5:00	Not Home		

749 Hobart Place NW	11/27/2016, 2:00 - 5:00	Not Home		
751 Hobart Place NW	11/27/2016, 2:00 - 5:00	Neutral/no issues with project but does not want to sign letter		国家 (2015年) (2015年) (2016年)
753 Hobart Place NW	11/27/2016, 2:00 - 5:00	Opposition		
755 Hobart Place NW	11/27/2016, 2:00 - 5:00	Not home		
757 Hobart Place NW	11/27/2016, 2:00 - 5:00	Signed		
759 Hobart Place NW	11/27/2016, 2:00 - 5:00	Not Home		
761 Hobart Place NW	11/27/2016, 2:00 - 5:00	Not interested in engaging		
763 Hobart Place NW	11/27/2016, 2:00 - 5:00	Not Home		
765 Hobart Place NW	11/27/2016, 2:00 - 5:00	Not Home		
767 Hobart Place NW	11/27/2016, 2:00 - 5:00	Signed	Figure Revenue	MAC CONTRACTOR STORES TO TAKE THE
769 Hobart Place NW	11/27/2016, 2:00 - 5:00	left information		
771 Hobart Place NW	11/27/2016, 2:00 - 5:00	Vacant property		
773 Hobart Place NW	11/27/2016, 2:00 - 5:00	Vacant/For Sale	STATE OF THE STATE	
775 Hobart Place NW	11/27/2016, 2:00 - 5:00	Not Home		
777 Hobart Place NW	11/27/2016, 2:00 - 5:00	Signed		De la Septembra de la company
779 Hobart Place NW	11/27/2016, 2:00 - 5:00	Opposition		
778 Hobart Place NW	11/27/2016, 2:00 - 5:00	left information		
2917 Georgia Avenue NW	11/11/2016, 5:00 - 7:00pm	signed	THE RESERVE OF THE PERSON NAMED IN	

PARK MORTON 200'				
649 Park Road	10/16/2016, 12:30 - 4:00	Signed Letter		
648 Park Road	10/16/2016, 12:30 - 4:00	Signed Letter		
647 Park Road	10/16/2016, 12:30 - 4:00	Signed Letter		Reduction States
646 Park Road	10/16/2016, 12:30 - 4:00	Signed Letter		
643 Park Road	10/16/2016, 12:30 - 4:00	Signed Letter	THE RESIDENCE OF A STATE OF A STA	MI BUTANTINES OF THE PARTY OF T
617 Park Road	10/16/2016, 12:30 - 4:00	Signed Letter		
615 Park Road	10/16/2016, 12:30 - 4:00	Signed Letter	TOTAL TOTAL PROPERTY OF THE PARTY OF THE PAR	
592 Park Road	10/16/2016, 12:30 - 4:00	Signed Letter	THE REPORT OF THE PROPERTY OF	
553 Park Road	10/16/2016, 12:30 - 4:00	Signed Letter - see note		IN STREET, STR
520 Park Road	10/16/2016, 12:30 - 4:00	Signed Letter		
518 Park Road	10/16/2016, 12:30 - 4:00	Signed Letter		
514 Park Road	10/16/2016, 12:30 - 4:00	Signed Letter		
508 Park Road	10/16/2016, 12:30 - 4:00	Signed Letter		
611 Park Road	10/16/2016, 12:30 - 4:00	Neutral or Still Deciding	11/6/2016, 1:30 - 5:30	Not home
600 Park Road	10/16/2016, 12:30 - 4:00	Neutral or Still Deciding	11/6/2016, 1:30 - 5:30	Not home
524 Park Road	10/16/2016, 12:30 - 4:00	Neutral or Still Deciding	11/6/2016, 1:30 - 5:30	Not home
522 Park Road	10/16/2016, 12:30 - 4:00	Neutral or Still Deciding	11/6/2016, 1:30 - 5:30	Not home
645 Park Road	10/16/2016, 12:30 - 4:00	Will call to follow-up		
621 Park Road	10/16/2016, 12:30 - 4:00	Do Not Bother		
613 Park Road	10/16/2016, 12:30 - 4:00	Busy - visit again	10/26/2016, 6:30pm ish	signed Letter
543 Park Road	10/16/2016, 12:30 - 4:00	Busy - visit again		
637 Park Road	10/16/2016, 12:30 - 4:00	Do Not Approach		
641 Park Road	10/16/2016, 12:30 - 4:00	Not Home		
639 Park Road	10/16/2016, 12:30 - 4:00	Not Home	11/6/2016, 1:30 - 5:30	Not home
635 Park Road	10/16/2016, 12:30 - 4:00	Not Home	11/6/2016, 1:30 - 5:30	VACANT
619 Park Road	10/16/2016, 12:30 - 4:00	Not Home	11/6/2016, 1:30 - 5:30	Not home
617 Park Road - basement unit (owner)	10/16/2016, 12:30 - 4:00	Not Home	10/26/2016, 6:30pm ish	signed Letter
611 Park Road	10/16/2016, 12:30 - 4:00	Not Home		

598 Park Road	10/16/2016, 12:30 - 4:00	Not Home	11/6/2016, 1:30 - 5:30	Not home
596 Park Road	10/16/2016, 12:30 - 4:00	Not Home	11/6/2016, 1:30 - 5:30	signed Letter
594 Park Road	10/16/2016, 12:30 - 4:00	Not Home	11/6/2016, 1:30 - 5:30	Not home
551 Park Road	10/16/2016, 12:30 - 4:00	Not Home	11/6/2016, 1:30 - 5:30	Not home
545 Park Road	10/16/2016, 12:30 - 4:00	Not Home	11/6/2016, 1:30 - 5:30	signed Letter
516 Park Road	10/16/2016, 12:30 - 4:00	Not Home	11/6/2016, 1:30 - 5:30	Not home
512 Park Road	10/16/2016, 12:30 - 4:00	Not Home	11/6/2016, 1:30 - 5:30	Not home
510 Park Road	10/16/2016, 12:30 - 4:00	Not Home	11/6/2016, 1:30 - 5:30	signed Letter
505 Park Road	10/16/2016, 12:30 - 4:00	Not Home	11/6/2016, 1:30 - 5:30	Not home
503 Park Road	10/16/2016, 12:30 - 4:00	Not Home	11/6/2016, 1:30 - 5:30	Not home
501 Park Road	10/16/2016, 12:30 - 4:00	Not Home - see note	124,4,2024,202	
650 Park Road (1/2 of the building)	10/16/2016, 12:30 - 4:00	Vacant or Under Construction	EL BETTRUS	
633 Park Road	10/16/2016, 12:30 - 4:00	Vacant or Under Construction		
549 Park Road	10/16/2016, 12:30 - 4:00	Vacant or Under Construction	BY STREET, NOW TO BE	
547 Park Road	10/16/2016, 12:30 - 4:00	Vacant or Under Construction		WE CHIEF YOU THE TOTAL TOTAL
649 Lamont Street	10/16/2016, 12:30 - 4:00	Not Home	11/5/2016, 1:30 - 5:30	Not home - see note
647 Lamont Street	10/16/2016, 12:30 - 4:00	Not Home	11/5/1010/100	THE HOME SECTION
645 Lamont Street	10/16/2016, 12:30 - 4:00	Opposition		
643 Lamont Street	10/16/2016, 12:30 - 4:00	Vacant or Under Construction	and the second second second	
641 Lamont Street	10/16/2016, 12:30 - 4:00	Vacant or Under Construction	Belle State of the State of the	
639 Lamont Street	10/16/2016, 12:30 - 4:00	Not Home		
637 Lamont Street	10/16/2016, 12:30 - 4:00	Not Home Not Home	11/5/2016, 1:30 - 5:30	signed Letter
635 Lamont Street	10/16/2016, 12:30 - 4:00	Not Home	11/3/2010, 1.30 - 3.30	Signed Letter
633 Lamont Street	10/16/2016, 12:30 - 4:00	Not Home		
631 Lamont Street	10/16/2016, 12:30 - 4:00	Not Home		
	10/16/2016, 12:30 - 4:00	Not Home		
629 Lamont Street	10/16/2016, 12:30 - 4:00	Not Home		
627 Lamont Street	10/16/2016, 12:30 - 4:00	Not Home		
625 Lamont Street	10/16/2016, 12:30 - 4:00	Not Home		
623 Lamont Street	10/16/2016, 12:30 - 4:00	Not Home		
621 Lamont Street		Not Home		
619 Lamont Street	10/16/2016, 12:30 - 4:00 10/16/2016, 12:30 - 4:00	Not Home		
617 Lamont Street	10/16/2016, 12:30 - 4:00	Not Home		
615 Lamont Street	10/16/2016, 12:30 - 4:00	Not Home		
613 Lamont Street	10/16/2016, 12:30 - 4:00	Not Home	_	
611 Lamont Street	10/16/2016, 12:30 - 4:00	Not Home	11/5/2016, 1:30 - 5:30	signed Letter
609 Lamont Street	A STATE OF THE PARTY OF THE PAR	temp renter provided landlord's info - follow-up via email	11/5/2016, 1.30 - 3.30	signed tetter
607 Lamont Street	10/16/2016, 12:30 - 4:00	Signed Letter		
605 Lamont Street	10/16/2016, 12:30 - 4:00 10/16/2016, 12:30 - 4:00	Owner not home; tenant non-english speaking; see note		
603 Lamont Street	10/16/2016, 12:30 - 4:00	Vacant or Under Construction		
601 Lamont Street		Signed Letter		
525 Lamont Street	10/16/2016, 12:30 - 4:00 10/16/2016, 12:30 - 4:00	The second secon	Market Committee of	
523 Lamont Street	10/16/2016, 12:30 - 4:00	Vacant or Under Construction		
521 Lamont Street	10/16/2016, 12:30 - 4:00	Not Home		
519 Lamont Street	10/16/2016, 12:30 - 4:00	Not Home	11/5/2016, 1:00 - 5:00	signed
517 Lamont Street	10/16/2016, 12:30 - 4:00	Not Home		
515 Lamont Street	10/16/2016, 12:30 - 4:00	Busy - visit again		
513 Lamont Street	10/16/2016, 12:30 - 4:00	Signed Letter		
511 Lamont Street	10/16/2016, 12:30 - 4:00	Vacant or Under Construction		
509 Lamont Street	10/16/2016, 12:30 - 4:00	Owner not home; ask for Julian		

507 Lamont Street	10/16/2016, 12:30 - 4:00	Not Home		
3316 Warder Street	10/8/2016, 2:00 - 5:30	Signed Letter		
3412 Warder Street	10/8/2016, 2:00 - 5:30	Signed Letter		
3410 Warder Street	10/16/2016, 12:30 - 4:00	Signed Letter		
3304 Warder Street	10/16/2016, 12:30 - 4:00	Neutral or Still Deciding		
3300 Warder Street	10/16/2016, 12:30 - 4:00	Not Home		
3302 Warder Street	10/16/2016, 12:30 - 4:00	Signed Letter		
3304 Warder Street	10/16/2016, 12:30 - 4:00	Not Home		
Street St. N. P.	exception and a support of the suppo	VM 53 25000 + 124 + 1393		
3306 Warder Street	10/16/2016, 12:30 - 4:00	see comment		
3308 Warder Street	10/16/2016, 12:30 - 4:00	Signed Letter		
3310 Warder Street	10/16/2016, 12:30 - 4:00	Not Home	11/5/2016, 1:00 - 5:00	Signed
3312 Warder Street	10/16/2016, 12:30 - 4:00	Busy - visit again	11/5/2016, 1:00 - 5:00	Signed
3314 Warder Street	10/16/2016, 12:30 - 4:00	Neutral or Still Deciding		
3318 Warder Street	10/16/2016, 12:30 - 4:00	Vacant or Under Construction	<b>阿里罗名芒王名《西</b> 里尔	
3400 Warder Street	10/16/2016, 12:30 - 4:00	Audra's house - supporter/steering committee		
3402 Warder Street	10/16/2016, 12:30 - 4:00	Busy - visit again		
3404 Warder Street	10/16/2016, 12:30 - 4:00	Not Home	11/6/2016, 1:30 - 5:30	signed Letter (2)
3406 Warder Street	10/16/2016, 12:30 - 4:00	Not Home		
3408 Warder Street	10/16/2016, 12:30 - 4:00	Did Not Open Door		
3414 Warder Street	10/16/2016, 12:30 - 4:00	Not Home		
3416 Warder Street	10/16/2016, 12:30 - 4:00	Not Home		
502 Park Road	10/16/2016, 12:30 - 4:00	Not Home		
504 Park Road	10/16/2016, 12:30 - 4:00	Signed Letter		
506 Park Road	10/16/2016, 12:30 - 4:00	Not Home		
640 Morton Street	11/6/2016, 1:30 - 5:30	Not Home		
642 Morton Street	11/6/2016, 1:30 - 5:30	Signed Letter (2)		
644 Morton Street	11/6/2016, 1:30 - 5:30 11/6/2016, 1:30 - 5:30	Signed (but no address) Undecided		
646 Morton Street	11/6/2016, 1:30 - 5:30	Not Home		1
648 Morton Street	11/6/2016, 1:30 - 5:30	Signed - see note		ROOM THE SELECTION OF T
650 Morton Street	11/6/2016, 1:30 - 5:30	Not home or vacant ?		
639 Morton Street 641 Morton Street	11/6/2016, 1:30 - 5:30	Not home		
643 Morton Street	11/6/2016, 1:30 - 5:30	Signed		
645 Morton Street	11/6/2016, 1:30 - 5:30	Not Home		
647 Morton Street	11/6/2016, 1:30 - 5:30	Not Home		
529 Lamont Street	11/5/2016, 1:00 - 5:00	Signed	TO SELECT THE CASE OF THE CASE	
223 Editorit Street				
PARK MORTON RESIDENTS		CONTRACTOR OF THE PARTY OF THE		
620 Morton St NW, Apt 12	11/22	2/2016 signed (2)	THE RESERVE AND ADDRESS OF THE PARTY OF THE	
610 Park Road NW, Apt 32		2/2016 signed (2)		File and the second
601 Morton Street NW		2/2016 signed		THE RESERVE OF THE PARTY OF THE
610 Morton Street NW, Apt 11		2/2016 signed	AND RELEASE OF THE PARTY.	THE PARTY OF SERVICE
601 Morton Street NW, Apt 11		2/2016 signed		
DOT MORESH SHEET MAN, WHEES	44/66			

620 Morton Street NW, #11	11/22/201	6 signed		The state of the s
601 Morton St. NW, #13	11/22/201			
615 Morton St NW, Apt 22	11/22/201	6 signed		
620 Park Road, NW Apt 21	11/22/201	6 signed		
615 Morton St NW, Apt 32	11/22/201	6 signed		
603 Morton St NW	11/22/201	6 signed		
620 Park Road NW, Apt 24	11/22/201	6 signed		
610 Park Road NW, Apt 22	11/22/201	6 signed		
617 Morton St NW	11/22/201		CT-MINES OF COLUMN	
615 Morton St NW, Apt 23	11/22/201	6 signed		CONTRACTOR DESCRIPTION OF
617 Morton St NW, Apt 23	11/22/201	6 signed		S David Marie Van De St
610 Park Road NW, Apt 21	11/22/201	6 signed		
602 Morton St NW, Apt 23	11/22/201			
600 Morton St NW, Apt 12	11/22/2016 signed			
651 Morton St NW, Apt 24	11/22/2016 signed			
600 Morton St NW, Apt 23	11/22/2016 signed			HERMINE THE RESERVE THE THE
600 Morton St NW, Apt 11	11/22/201	6 signed		
OTHER NEARBY RESIDENTIAL				
434 Manor Place NW	11/6/2016, 1:00 - 5:00	Signed (2 letters)		Marie Company Company
642 Lamont St. NW	11/11/2016, 5:430pm - 7:00pm	Signed		
	11/19/2016, 11:00 - 1:30 (Luray		TOTAL BOOK OF A SECOND	
457 Luray Place NW	Warder meeting)	Signed		
611 Otis Place NW	11/2/2016, 7:00 Park View UNC	Signed		
732 Quebec Place NW	11/2/2016, 7:00 Park View UNC	Signed		
438 Manor Place NW	11/2/2016, 7:00 Park View UNC	Signed		MARIE SIDYIA SERVICE
753 Quebec Place NW	11/2/2016, 7:00 Park View UNC	Signed		
644 Keefer Place NW	11/27/2016, 2:00 - 5:00pm	signed	Section of the sectio	
3232 Georgia Avenue NW, Apt 306	11/27/2016, 2:00 - 5:00pm	Signed		
654 Keefer Place NW	10/15/2016, 1L00 - 5:00pm	signed		
3220 Georgia Avenue NW	10/26/201		SPENS BUTTONS NOT	
3220 Georgia Avenue NW				
	10/26/201	6 signed		
3220 Georgia Avenue NW	10/26/201	6 signed		
3220 Georgia Avenue NW BUSINESSES AND COMMUNITY ORGANIZATIONS	10/26/201 10/12/201 10/15/201	6 signed 6 signed		
3220 Georgia Avenue NW  BUSINESSES AND COMMUNITY ORGANIZATIONS Neighborhood Development Company	10/26/201 10/12/201 10/15/201 10/26/201	6 signed 6 signed 6 signed 6 signed 6 signed		
3220 Georgia Avenue NW  BUSINESSES AND COMMUNITY ORGANIZATIONS Neighborhood Development Company Tchoup's/Alfie's	10/26/201 10/12/201 10/15/201 10/26/201 10/26/201	6 signed		
3220 Georgia Avenue NW  BUSINESSES AND COMMUNITY ORGANIZATIONS Neighborhood Development Company Tchoup's/Alfie's Yoga District	10/26/201 10/12/201 10/15/201 10/26/201 10/26/201 10/15/201	6 signed		
3220 Georgia Avenue NW  BUSINESSES AND COMMUNITY ORGANIZATIONS Neighborhood Development Company Tchoup's/Alfie's Yoga District Colony Club	10/26/201 10/12/201 10/15/201 10/26/201 10/26/201 10/15/201 11/23/201	6 signed		
3220 Georgia Avenue NW  BUSINESSES AND COMMUNITY ORGANIZATIONS Neighborhood Development Company Tchoup's/Alfie's Yoga District Colony Club Heat Da Spot	10/26/201 10/12/201 10/15/201 10/26/201 10/26/201 10/15/201	6 signed		